

Item No.: 7a_supp
Date of Meeting: August 9, 2011







WATERFRONT SEATTLE

FRAMEWORK PLAN & CONCEPTUAL DESIGN

POTENTIAL DESIGN AND CONSTRUCTION OF EARLY PROJECTS*

2010

2011

2012

2013

2014

2015

2016

2017

2018

2019

DESIGN ALASKAN WAY + ELLIOTT-WESTERN CONNECTION

DESIGN PUBLIC SPACES IN RIGHT OF WAY

PROPOSED SR99 TUNNEL OPENS

VIADUCT DEMOLITION

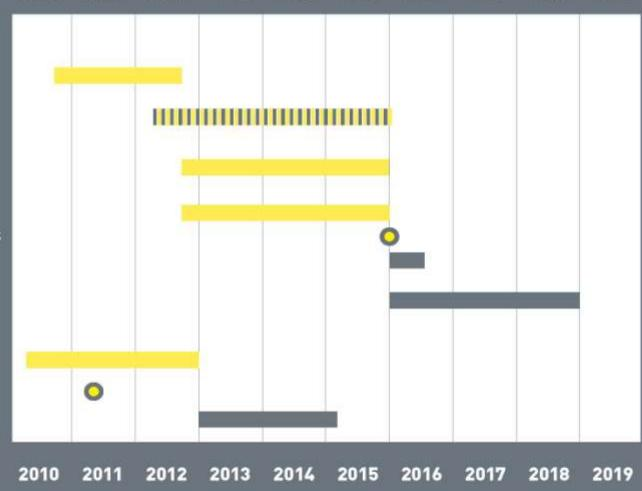
CONSTRUCT PUBLIC SPACES, STREETS AND UTILITIES

ELLIOTT BAY SEAWALL

DESIGN

PREFERRED ALTERNATIVE SELECTED

CONSTRUCTION







^{*}EARLY PROJECTS COULD INCLUDE: Improved east-west pedestrian connections Railroad Way S. pedestrian street Pedestrian bridge at Vine St & hillclimb assist at Union St Waterfront Park, Pier 62/63



Waterfront Seattle Guiding Principles

These principles were developed by the Central Waterfront Committee to capture the key civic goals and objectives that should shape the creation of new public spaces on the Central Waterfront project. They expand on established principles from existing city policies, and civic efforts.

- Create a waterfront for all.
- Put the shoreline and innovative, sustainable design at the forefront.
- Reconnect the city to its waterfront.
- Embrace and celebrate Seattle's past, present and future.
- Improve Access and Mobility (for people and goods).
- Create a bold vision that is adaptable over time.
- Develop consistent leadership—from concept to construction to operations.



Central Waterfront Committee

- Dedicated to creating "A waterfront for all"
- Central Waterfront Committee using its expertise to advise the city on design, public engagement, partnerships and financing, operations and programming
- This is a long-term project that will need a significant civic investment
- Charged with creating the project's ongoing partnership / entity







WHAT WOULD YOU MOST LOVE TO SEE ON THE WATERFRONT?

PUBLIC INPUT SURVEY SUMMARY









OPPORTUNITIES TO TOUCH THE WATER

PARKS AND OPEN SPACE

OPPORTUNITIES FOR VIEWS



WHAT WOULD YOU BE MOST DISAPPOINTED TO SEE ON THE WATERFRONT?

PUBLIC INPUT SURVEY SUMMARY









VIEW BLOCKING STRUCTURES AND LARGE-SCALE PRIVATE COMMERCIAL DEVELOPMENT

OVERSIZED ROADS AND PARKING LOTS AND TOO MUCH HARDSCAPE

TOURIST-ORIENTED USES INCLUDING CHAIN RESTAURANTS AND SHOPS THAT DO NOT FEEL AUTHENTIC TO SEATTLE



TOP 4 PLACES ON THE WATERFRONT

PUBLIC INPUT SURVEY SUMMARY









OLYMPIC SCULPTURE PARK / MYRTLE EDWARDS PARK



PIER 48



SEATTLE AQUARIUM + WATERFRONT PARK



WHAT MAIN USES WOULD ATRACT YOU TO THE WATERFRONT REGULARLY?

PUBLIC INPUT SURVEY SUMMARY











PARKS AND PLACES TO STROLL AND SIT

CONCERTS, EVENTS, PUBLIC GATHERING SPACES AND DESTINATIONS

A DIVERSE RANGES OF EATING EXPERIENCES THAT APPEAL TO LOCALS AS WELL AS TOURISTS

PATHWAYS FOR RUNNING, STROLLING AND BIKING





PRELIMINARY DESIGN CONCEPTS 3 CONCEPTS | 3 SCALES

CITY SCALE URBAN FRAMEWORK SCALE WATERFRONT SCALE



CITY SCALE

"RECENTERING SEATTLE AROUND THE BAY"









URBAN FRAMEWORK SCALE

"CONNECTING THE CITY TO THE WATERFRONT"



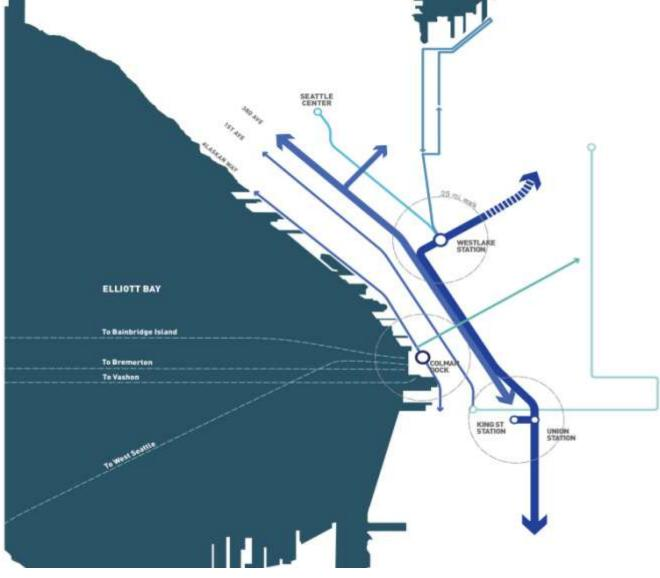
CENTRAL WATERFRONT FRAMEWORK THE NORTH END THE BELLTOWN BLUFF **BELL HARBOR** THE AGUARIUM + MARKET **DOWNTOWN COMMERCIAL PIERS** COLMAN DOCK PIONEER SQUARE **ELLIOTT BAY** THE PORT + STADIUMS





CENTRAL WATERFRONT TRANSIT FRAMEWORK

MULTI-MODAL TRANSIT HUB
WATER TRANSIT
MONORAIL
FIRST HILL STREET CAR
POTENTIAL MADISON ST TROLLEY BUS
SOUTH LAKE UNION STREET CAR
3RD AVE CITY BUS SERVICE
UNDERGROUND BUS + LIGHT RAIL
POTENTIAL 1³² AVE TRANSIT
POTENTIAL WATERFRONT TRANSIT





PARKING

O POTENTIAL PARKING

EXISTING PARKING

PEDESTRIAN CONNECTIONS

MULTI-MODAL TRANSIT HUB

WATER TRANSIT

MONORAIL

FIRST HILL STREET CAR

POTENTIAL MADISON ST TROLLEY BUS

SOUTH LAKE UNION STREET CAR

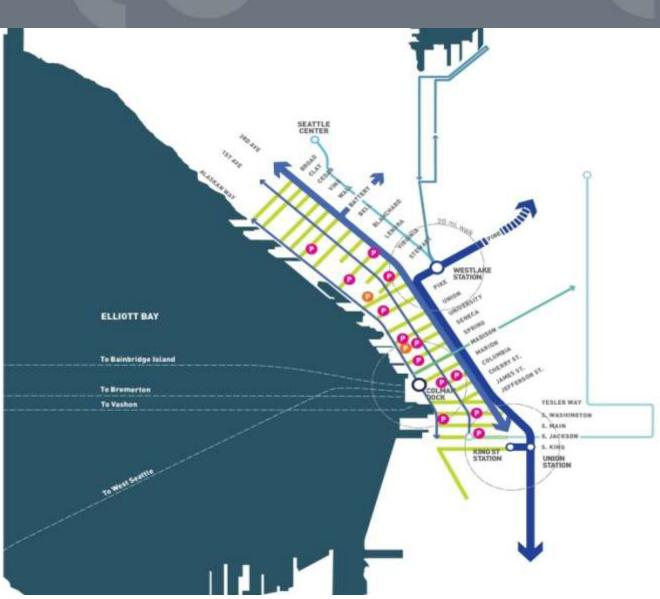
3RD AVE CITY BUS SERVICE

UNDERGROUND BUS + LIGHT RAIL

POTENTIAL 15T AVE TRANSIT

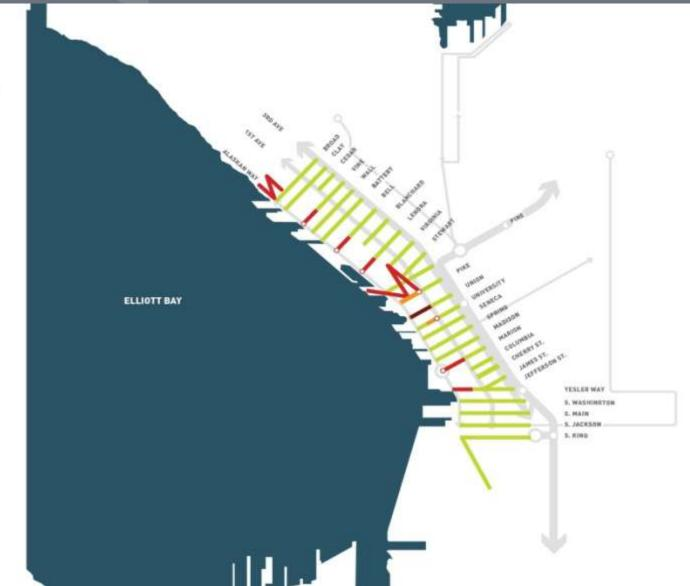
POTENTIAL WATERFRONT TRANSIT







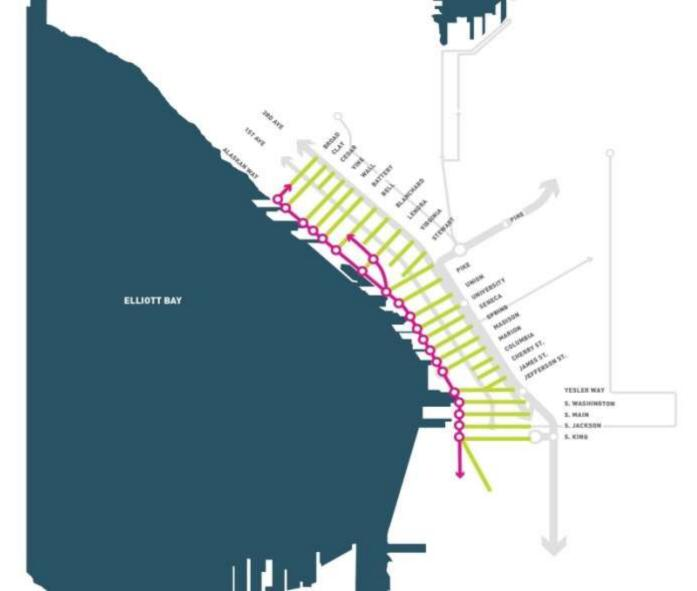
PEDESTRIAN ACCESS ELEMENTS



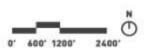




INTERSECTIONS









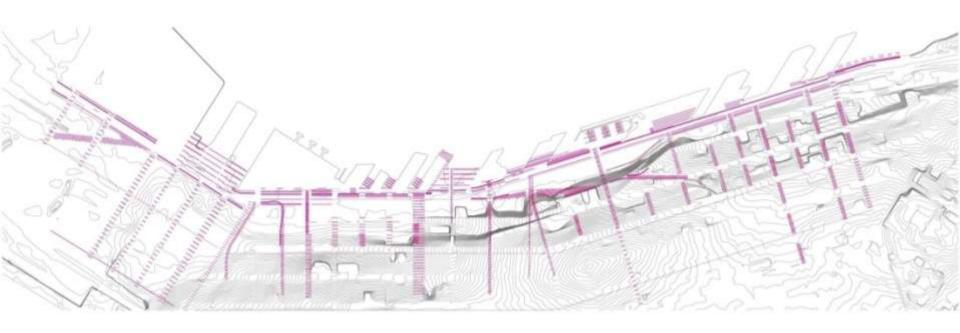


WATERFRONT SCALE

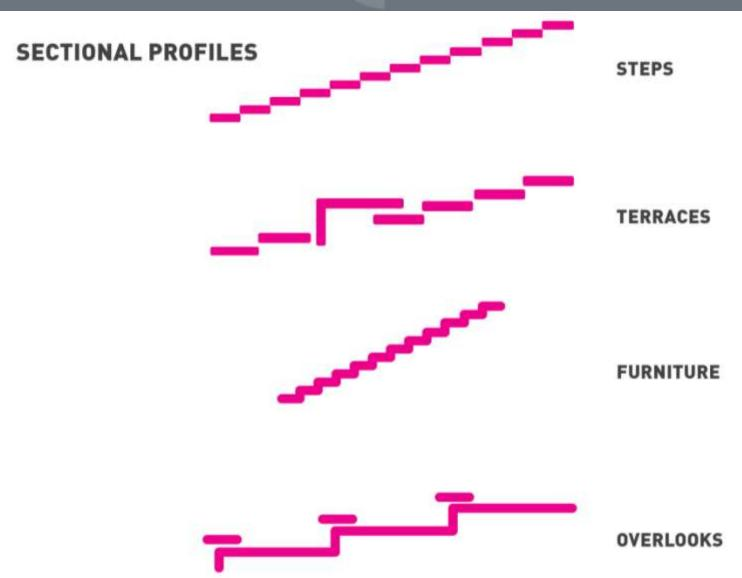
"TIDELINES AND FOLDS"



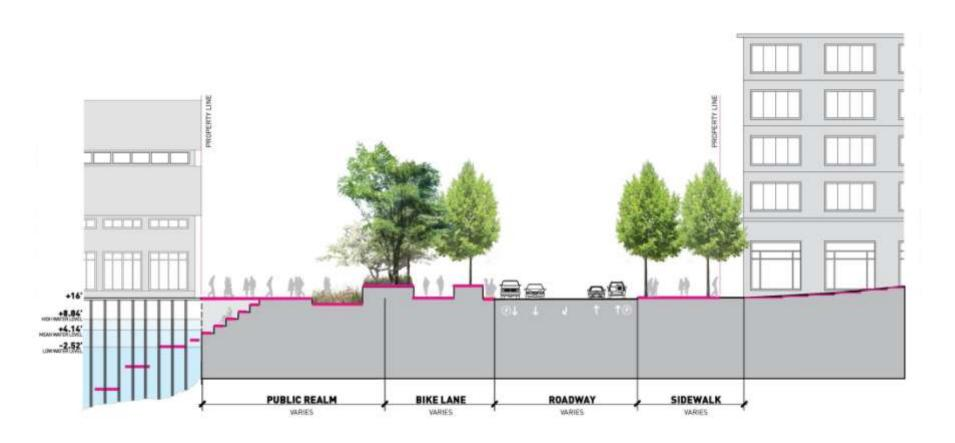
TIDELINES










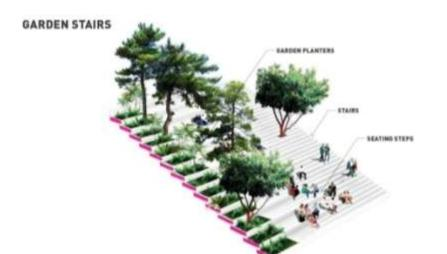









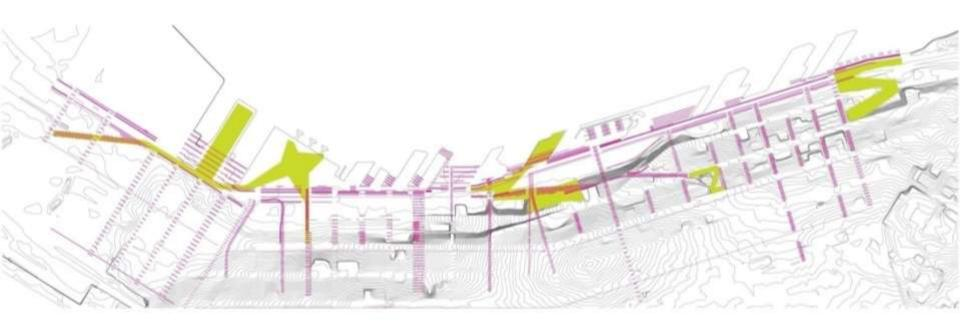









LANDFORM FOLDS



waterfront Seattle.org





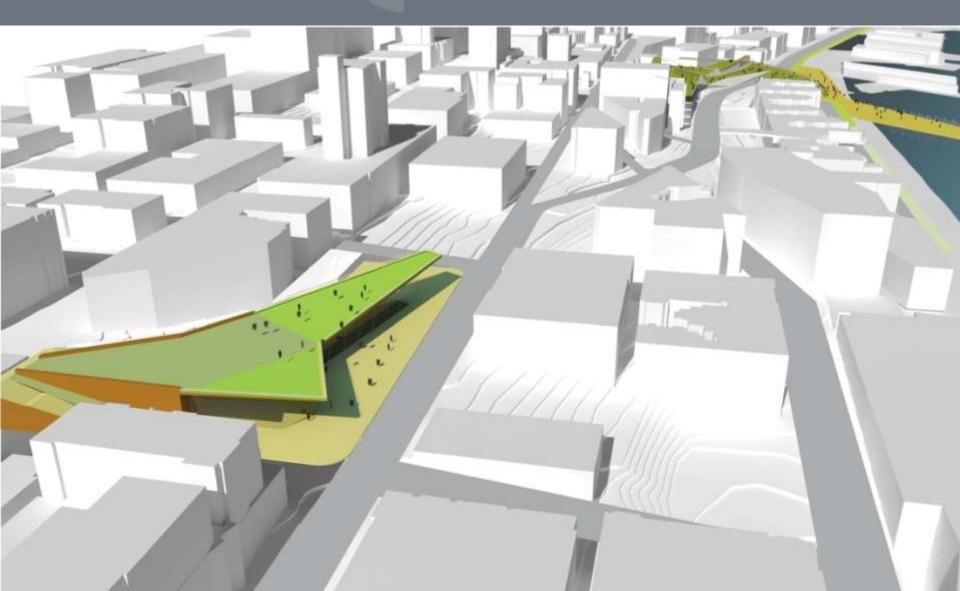
AQUARIUM PLAZA



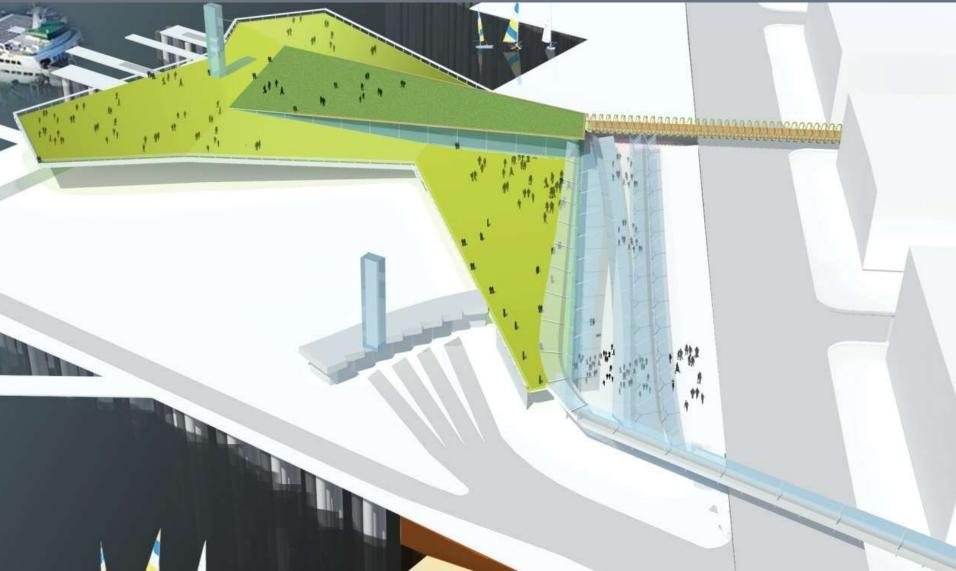














FERRY PARK SUN LAWN

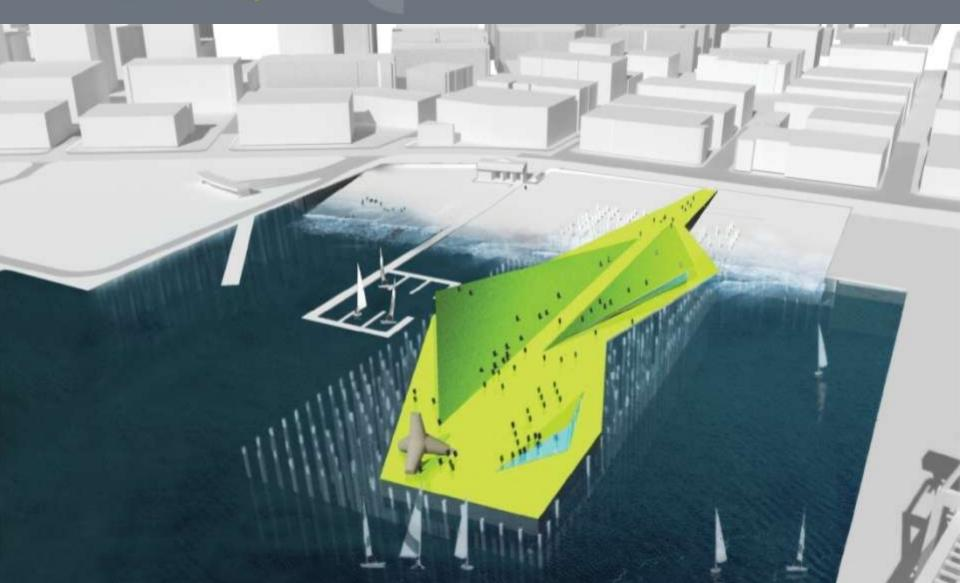




COLMAN DOCK GALLERY



waterfront Seattle.org





PIER 48 FESTIVAL PIER + THE PORT







What's Next?

- Focused coordination with the Seawall replacement team
- Design team develops second iteration of Framework Plan and Concept Design
- Public outreach & engagement: get people down to the waterfront in Summer 2011
- Next big public event: October 2011
- Concept Design, Phasing Plan and Financing Strategy complete by mid-2012





Questions